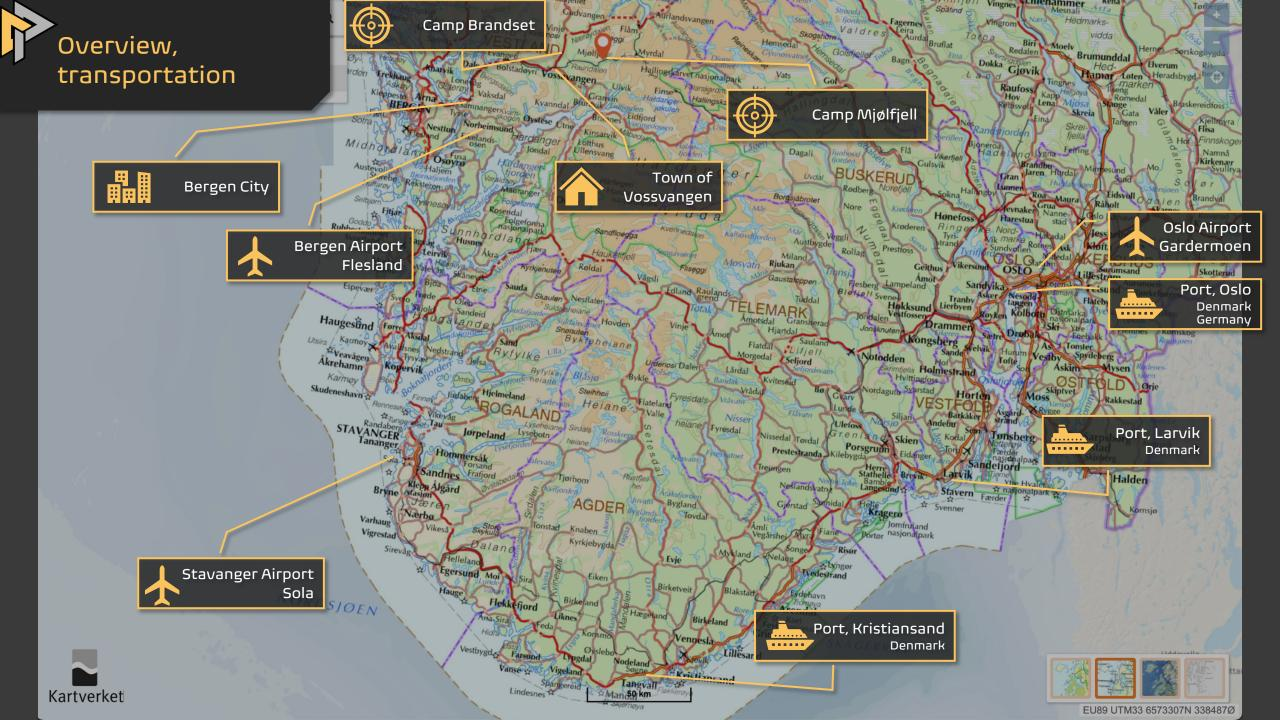
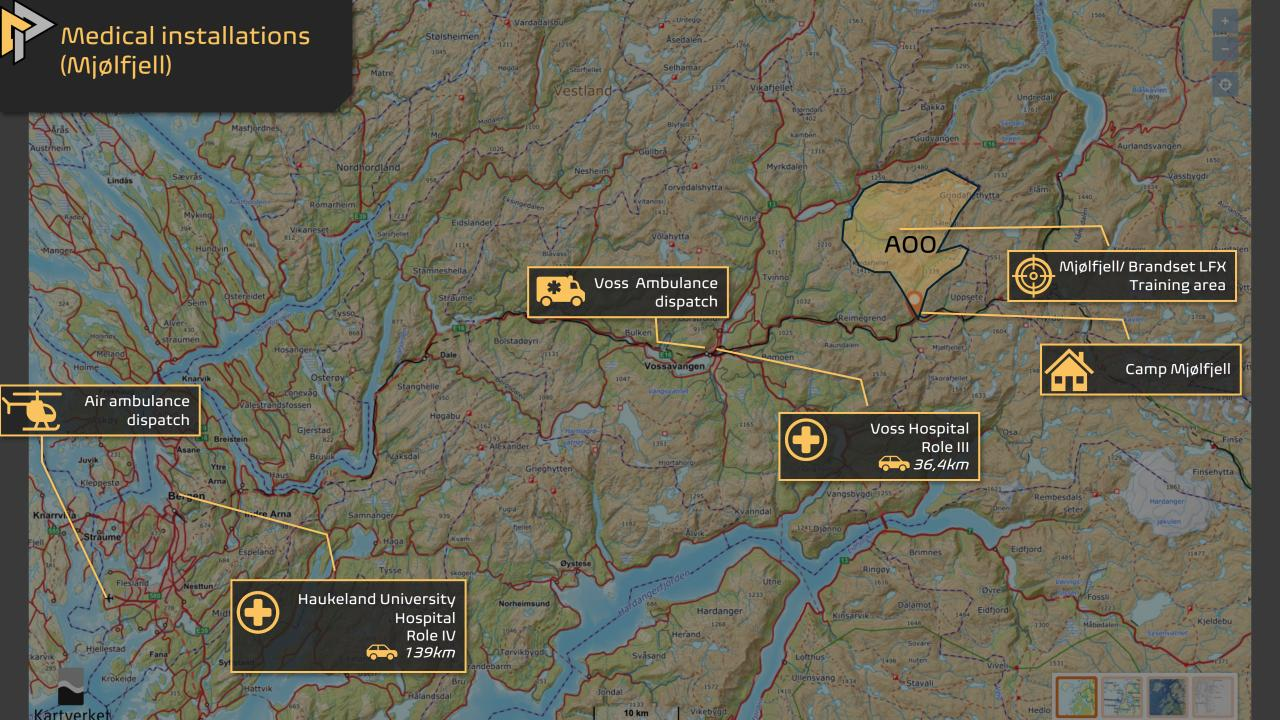
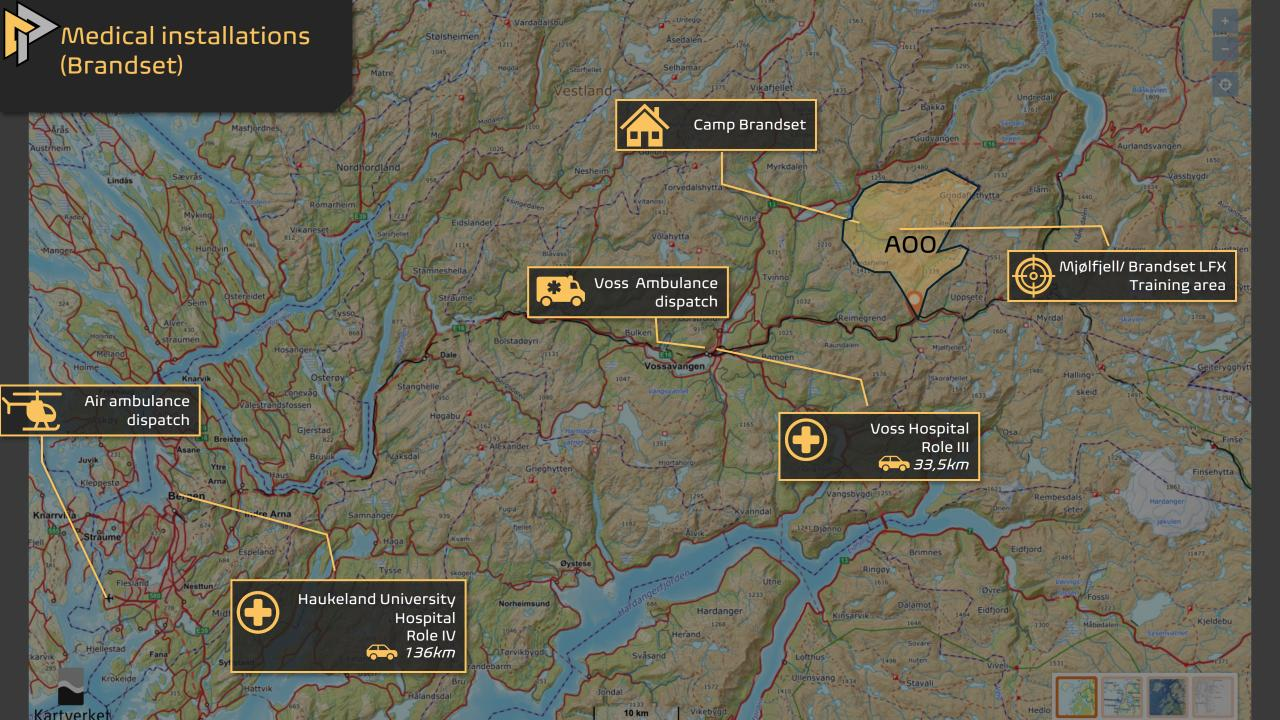


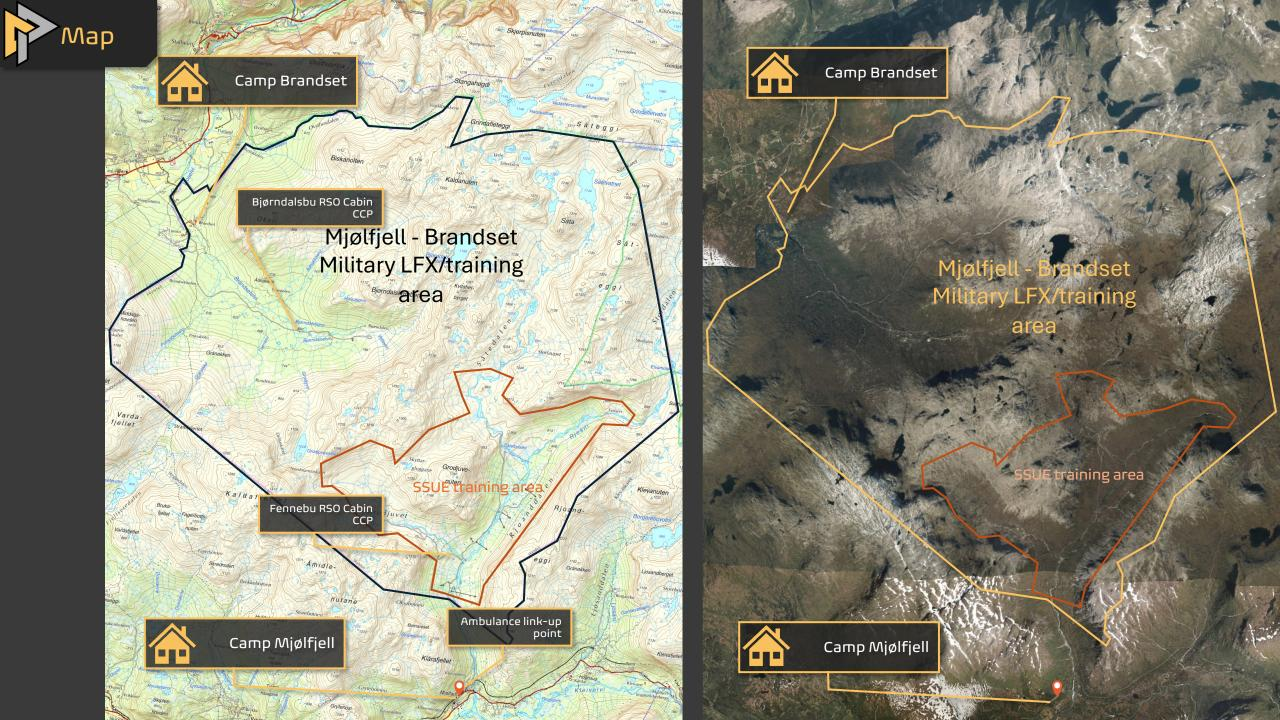
Annex A Target pack: Mjølfjell & Brandset training area

- Overview map, transportation
- Medical installations
- Map, training area
- Infrastructure
- Enviromental
- Photos, training area
- Photos, facilities















Terrain:

Below 750m ASL, woodland and marshland.

Above 750m ASL, rocky semi-arid mountainous terrain to arid mountainous terrain.

Weather:

The weather can change quickly in this area. Channelized heavy wind can cause difficult conditions combined with rain. Affects visibility and wind chill factor



Precipitation mm



